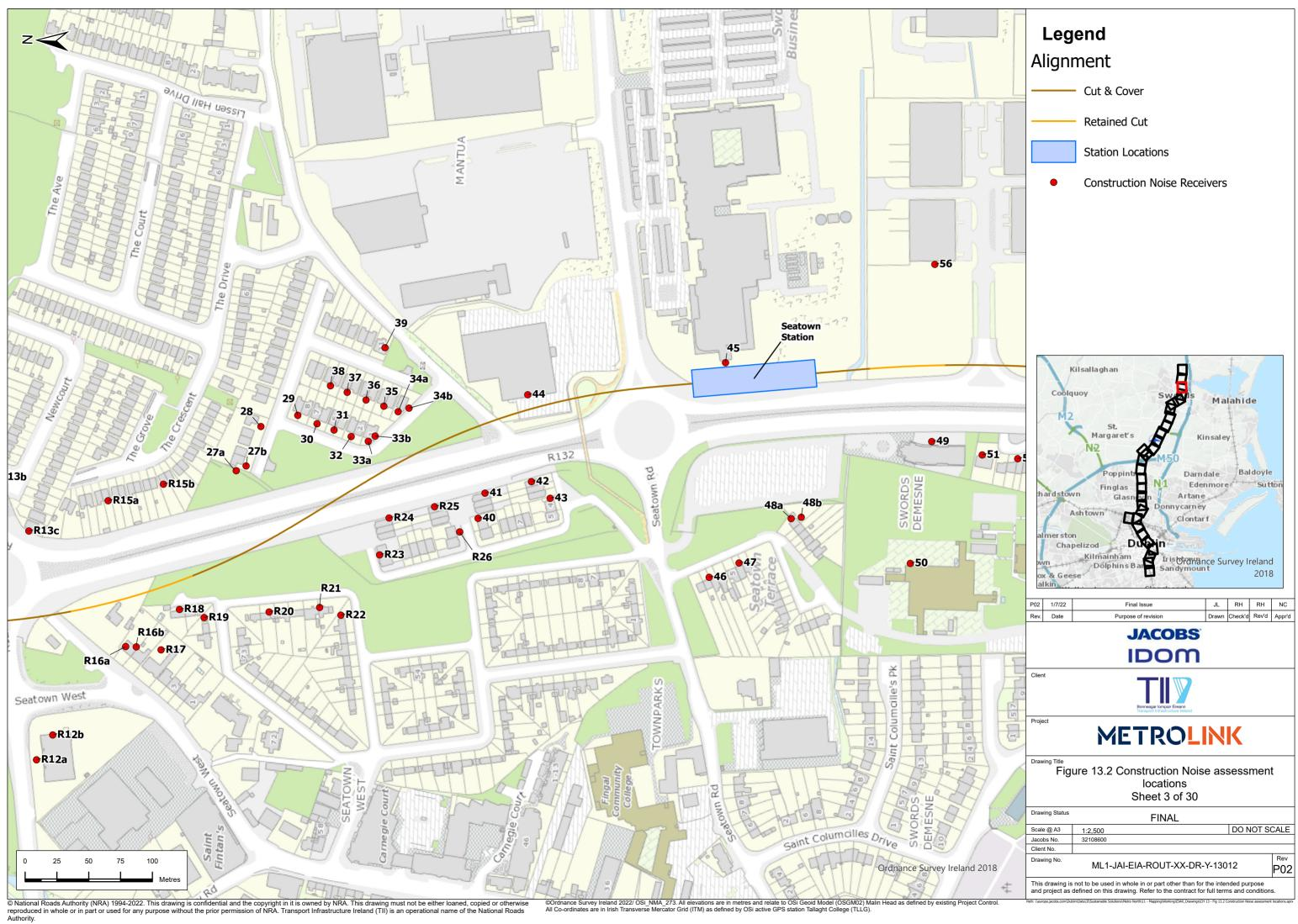
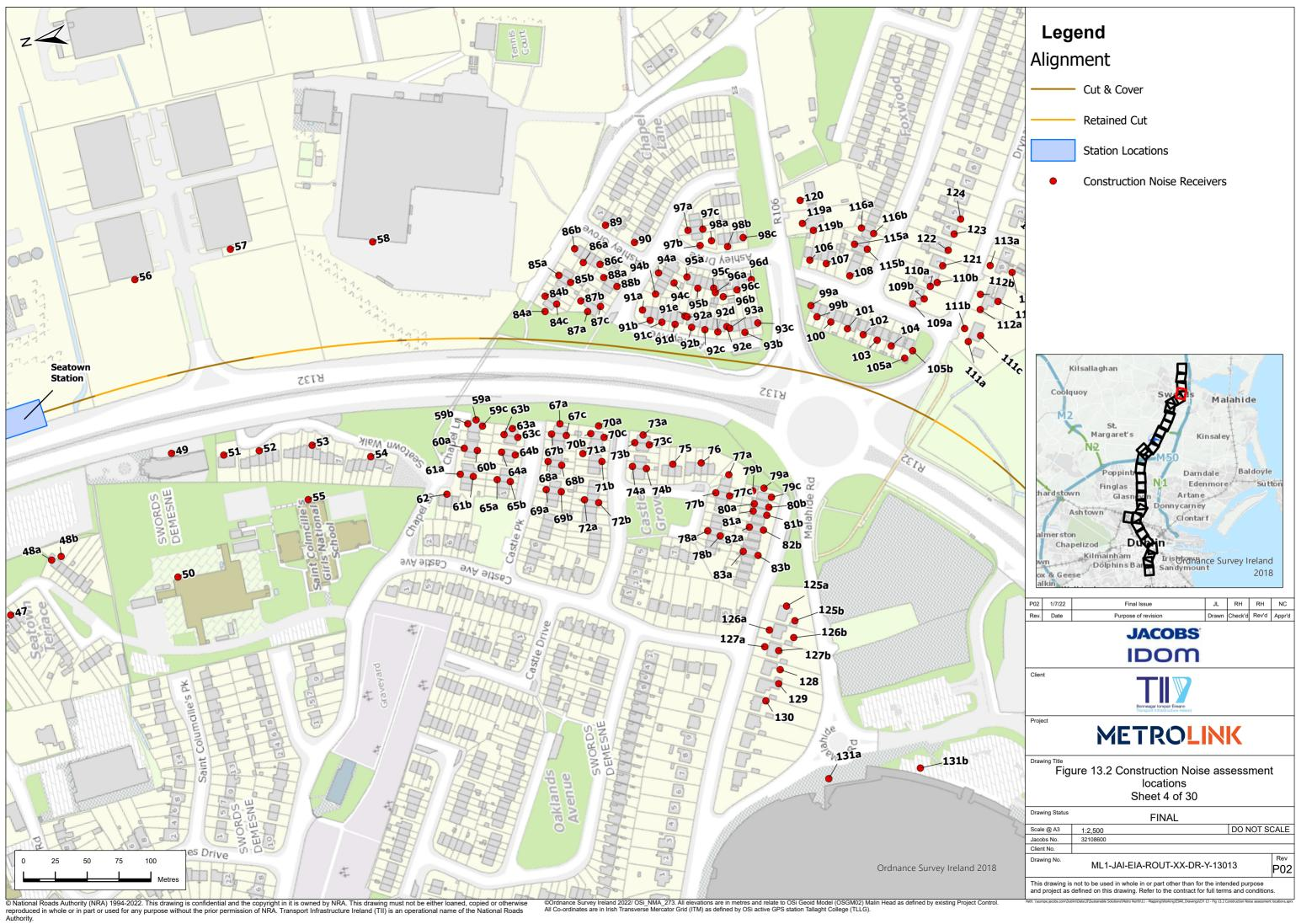
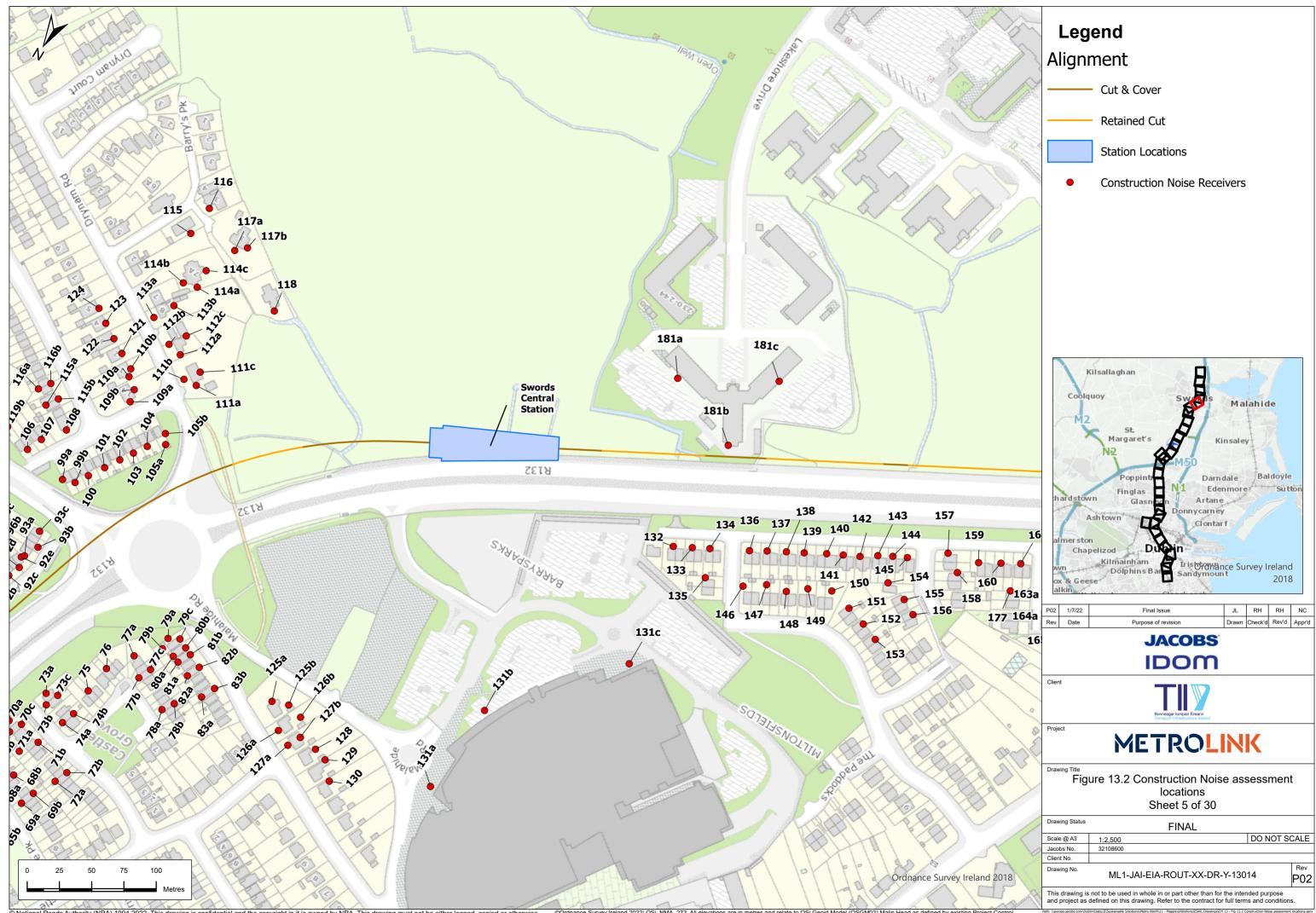


©Ordnance Survey Ireland 2022/OSi\_NMA\_273. All elevations are in metres and relate to OSi Geoid Model (OSGM02) Malin Head as defined by of All Co-ordinates are in Irish Transverse Mercator Grid (ITM) as defined by OSi active GPS station Tallaght College (TLLG).

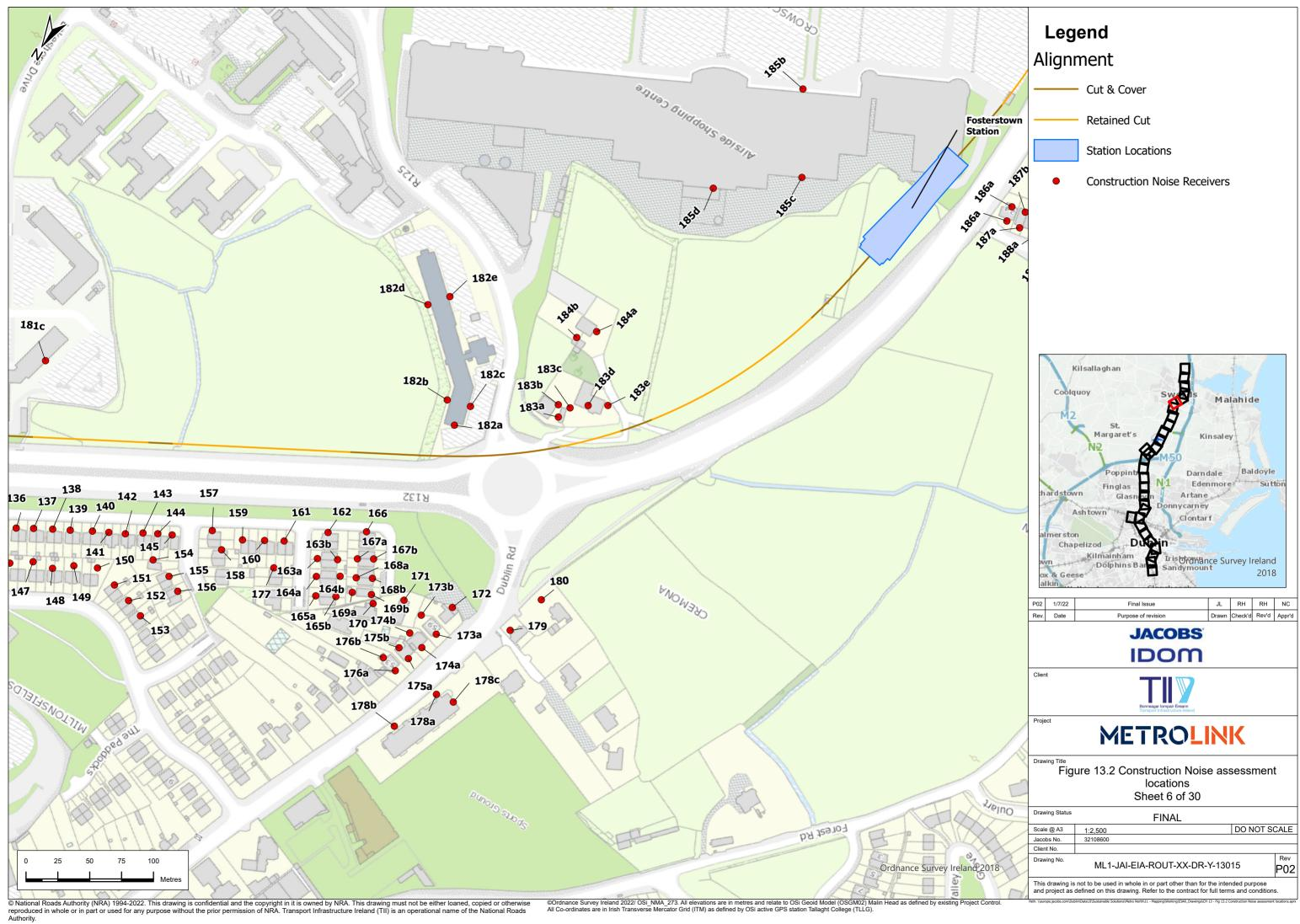


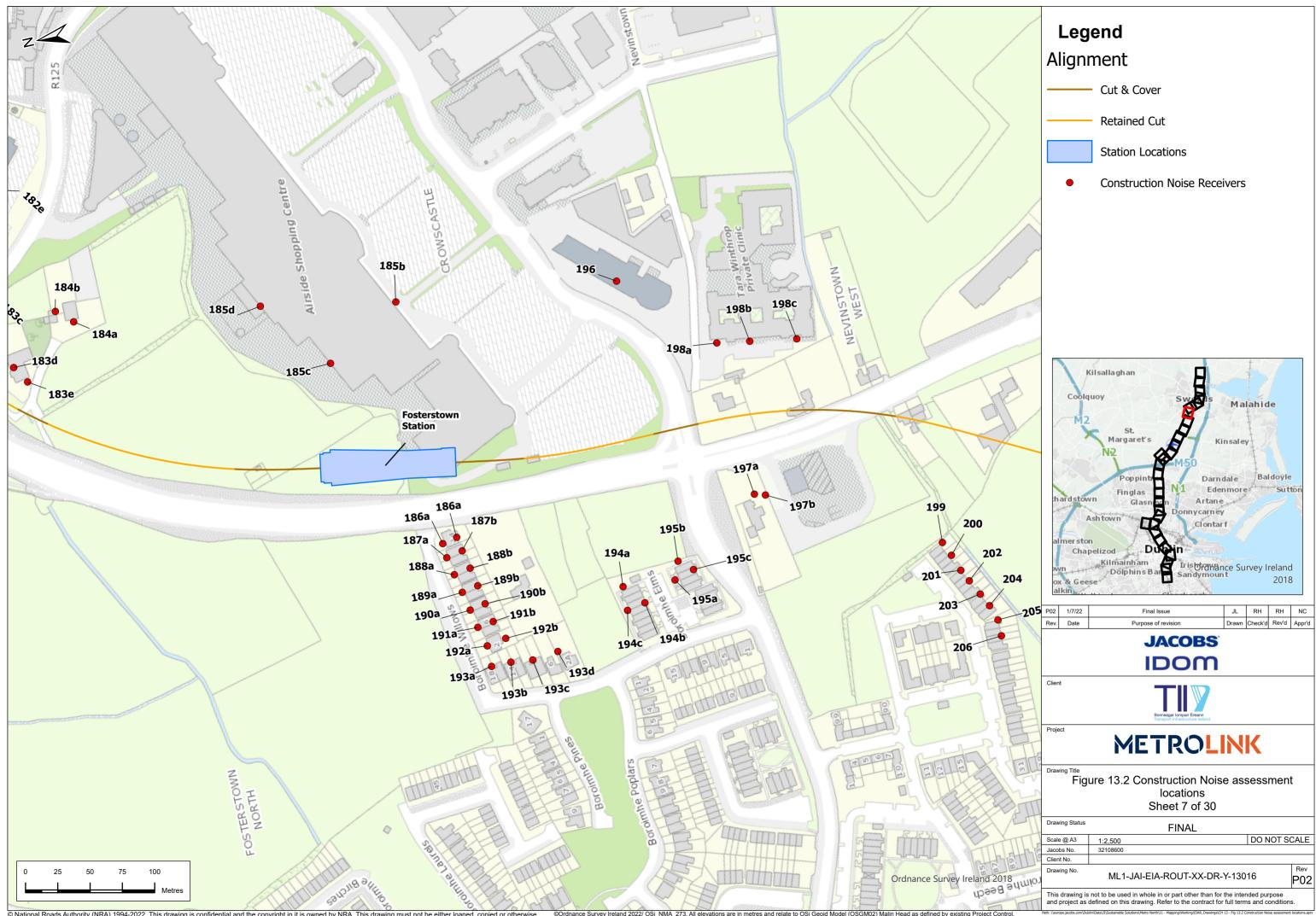


©Ordnance Survey Ireland 2022/OSI\_NMA\_273. All elevations are in metres and relate to OSi Geoid Model (OSGM02) Mail All Co-ordinates are in Irish Transverse Mercator Grid (ITM) as defined by OSi active GPS station Tallaght College (TLLG).

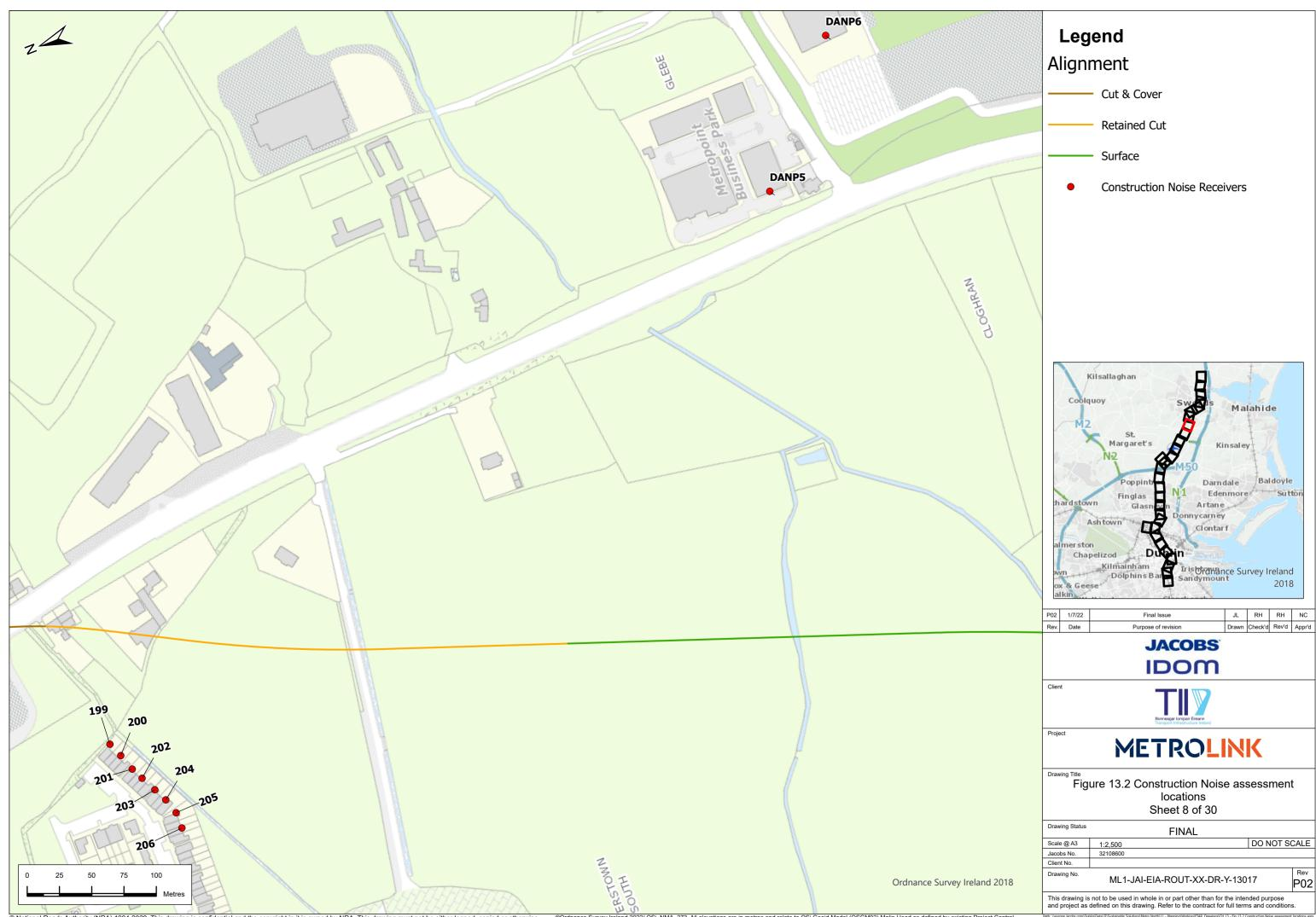


©Ordnance Survey Ireland 2022/ OSi\_NMA\_273. All elevations are in metres and relate to OSi Geoid Model (OSGM02) Ma All Co-ordinates are in Irish Transverse Mercator Grid (ITM) as defined by OSi active GPS station Tallaght College (TLLG).

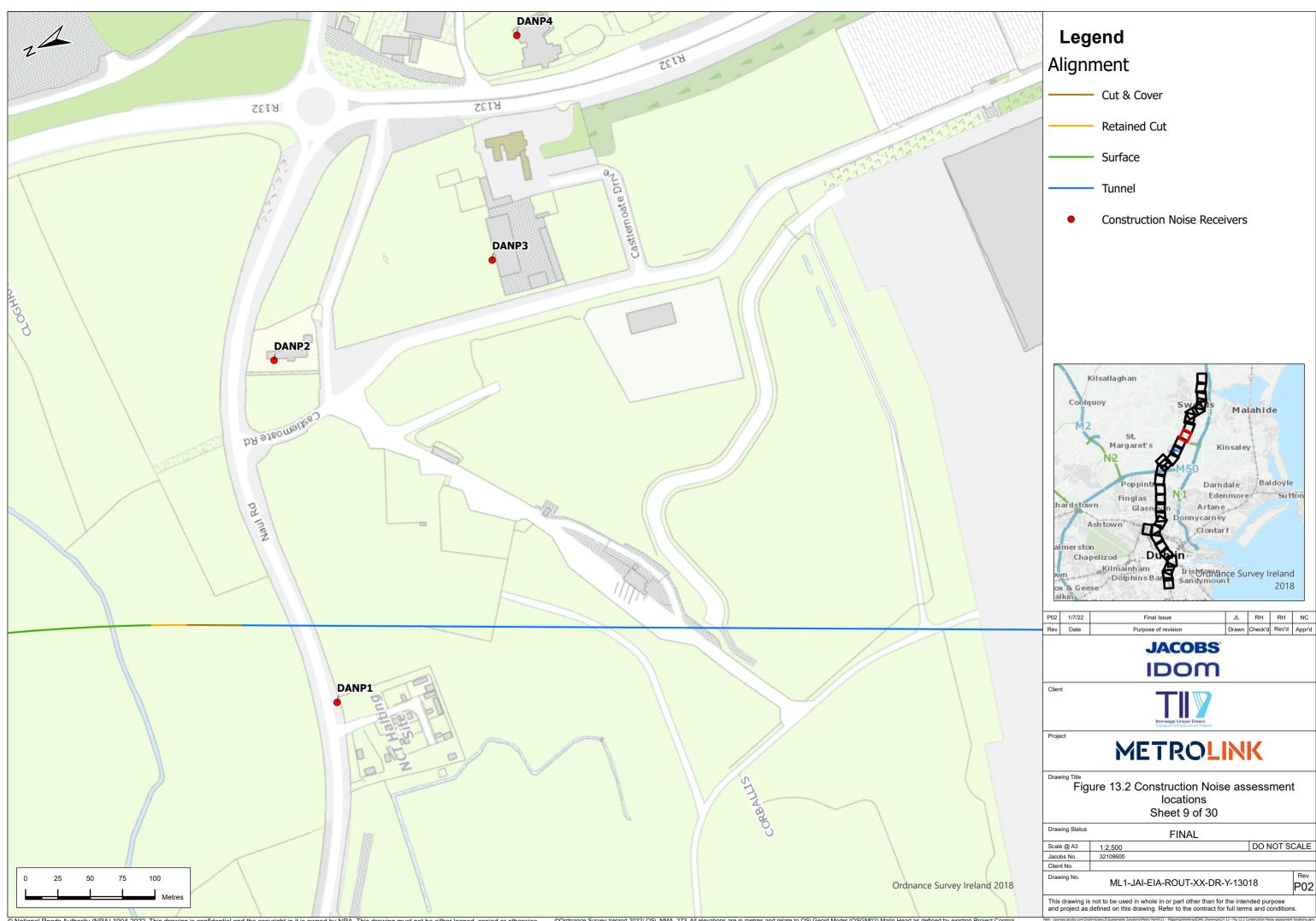




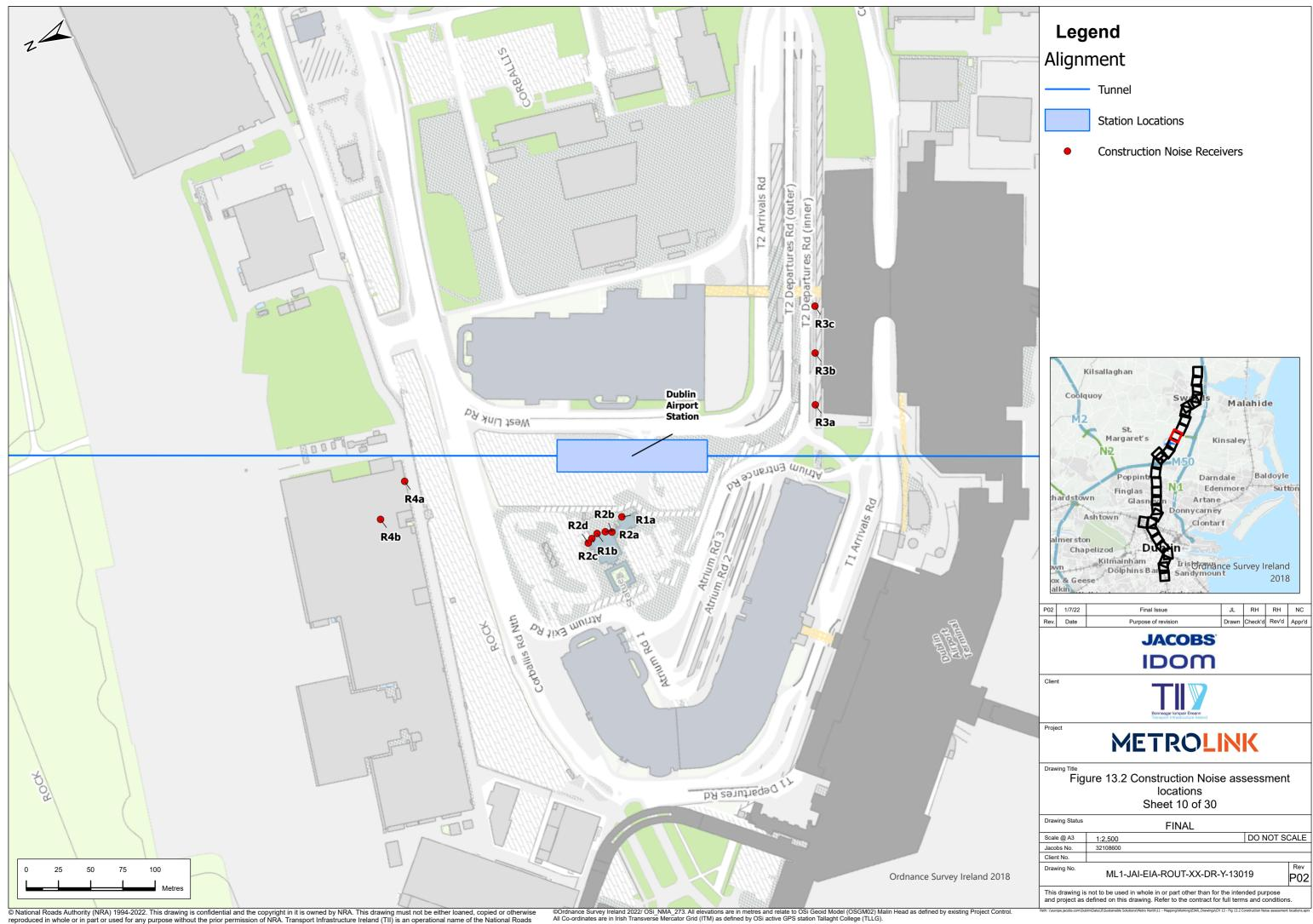
COrdnance Survey Ireland 2022/ OSi\_NMA\_273. All elevations are in metres and relate to OSi Geoid Model (OSGM02) Ma All Co-ordinates are in Irish Transverse Mercator Grid (ITM) as defined by OSi active GPS station Tallaght College (TLLG).

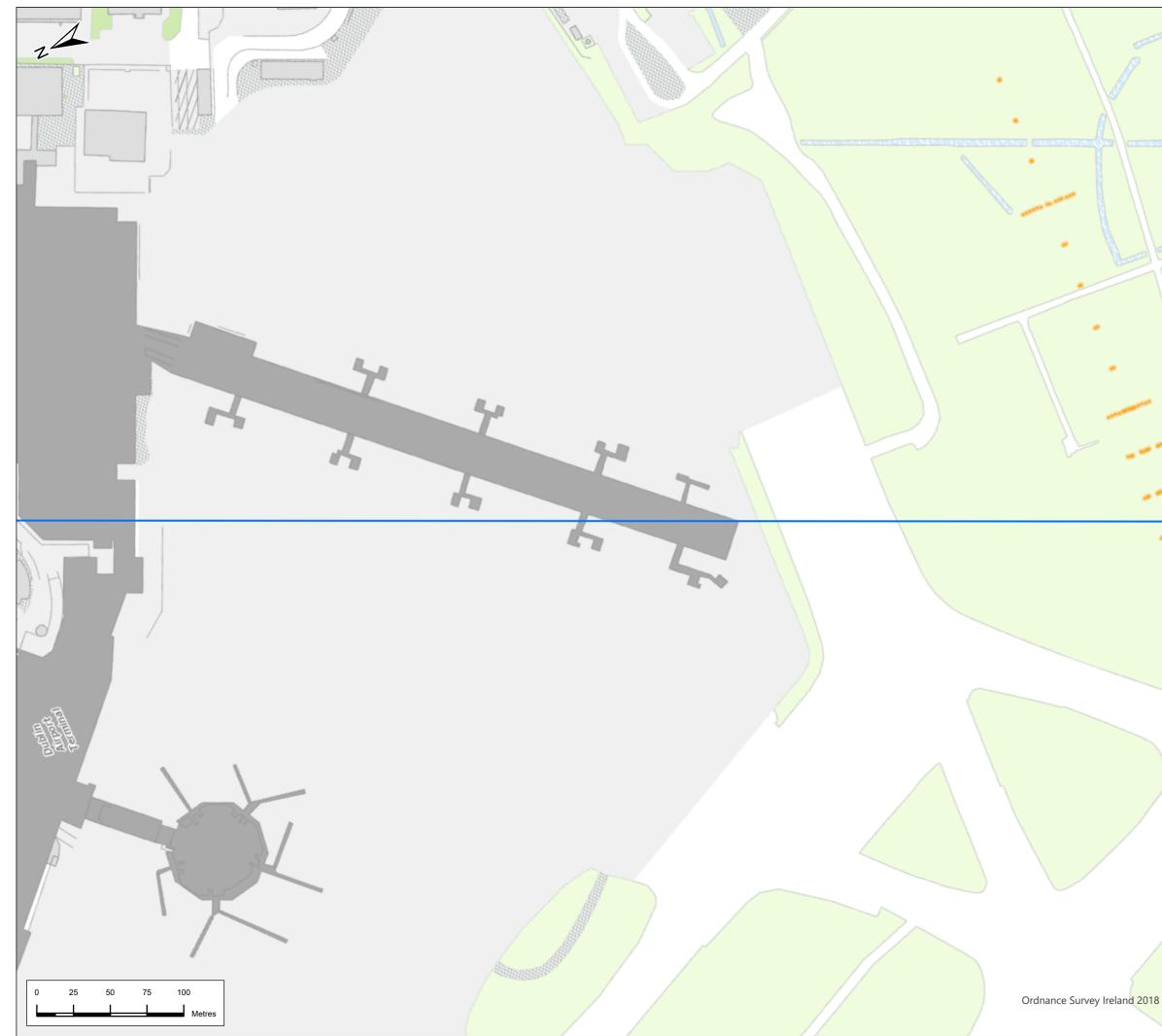


©Ordnance Survey Ireland 2022/ OSi\_NMA\_273. All elevations are in metres and relate to OSi Geoid Model (OSGM02) Malin Head as defined by existing Project Control All Co-ordinates are in Irish Transverse Mercator Grid (ITM) as defined by OSi active GPS station Tallaght College (TLLG).

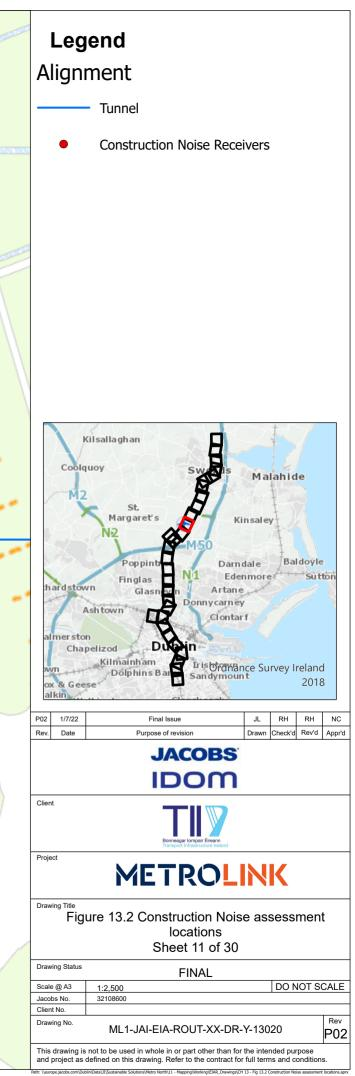


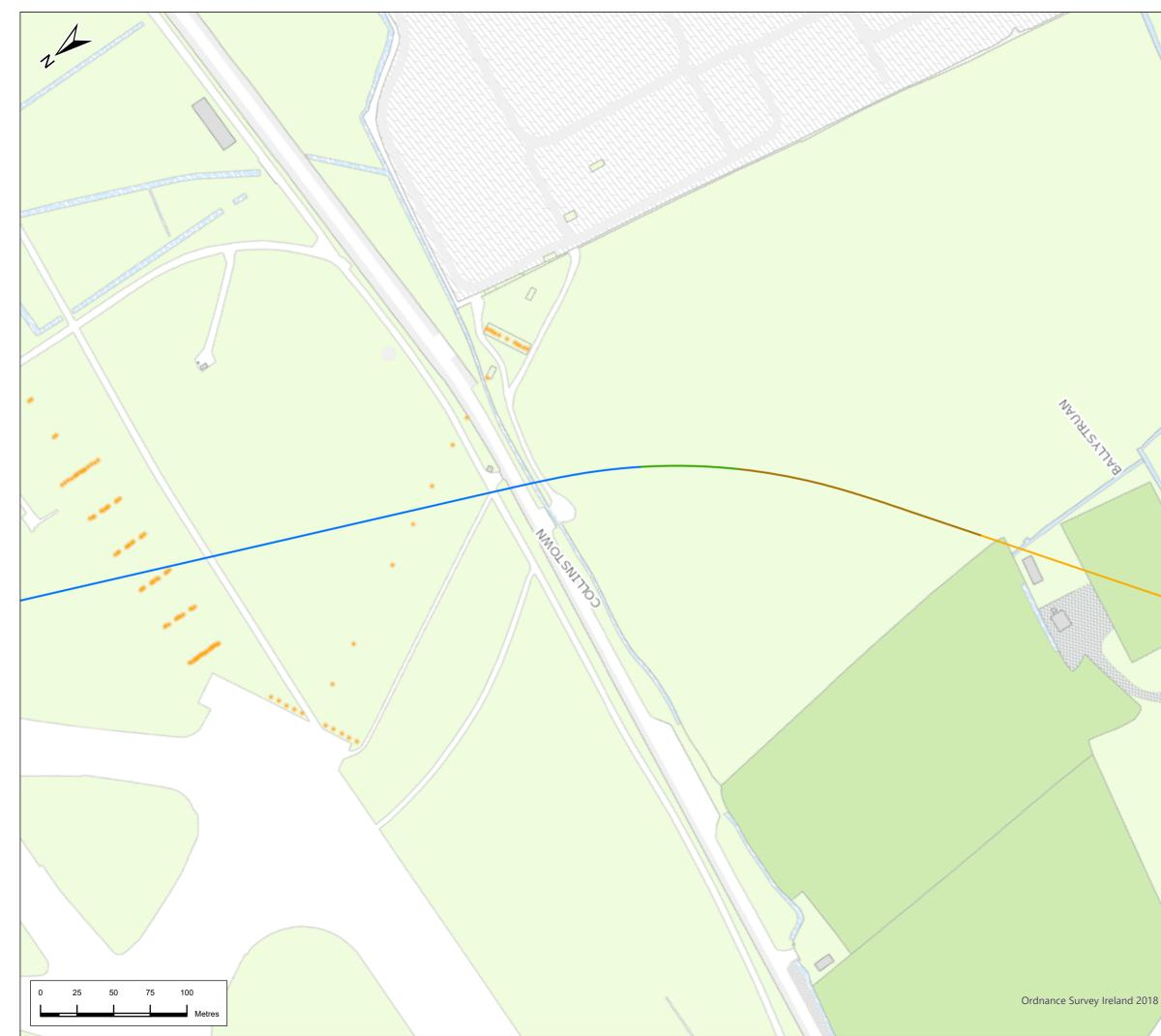
©Ordnance Survey Ireland 2022/ OSi\_NMA\_273. All elevations are in metres and relate to OSi Geoid Model (OSGM02) Malin Head as defined by existing Project Control All Co-ordinates are in Irish Transverse Mercator Grid (ITM) as defined by OSi active GPS station Tallaght College (TLLG).



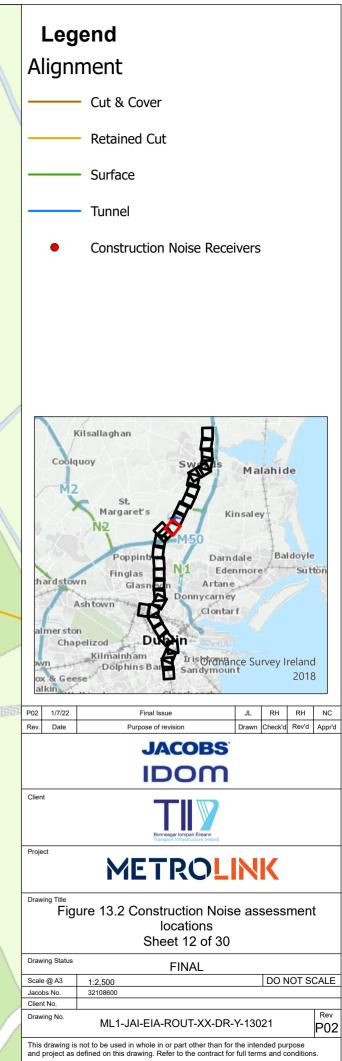


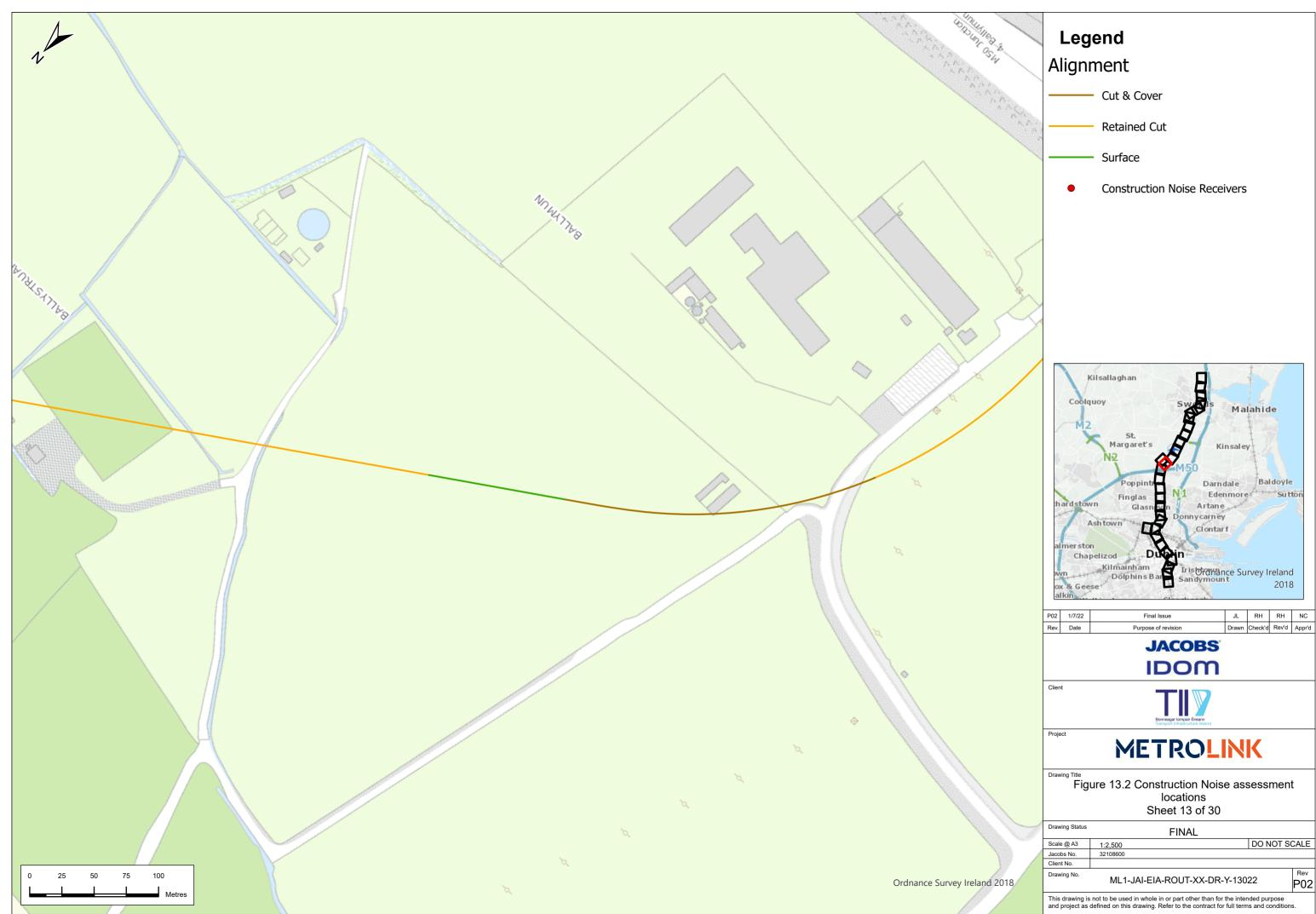
©Ordnance Survey Ireland 2022/OSi\_NMA\_273. All elevations are in metres and relate to OSi Geoid Model (OSGM02) Malin Head as defined by existing Project Control All Co-ordinates are in Irish Transverse Mercator Grid (ITM) as defined by OSi active GPS station Tallaght College (TLLG).





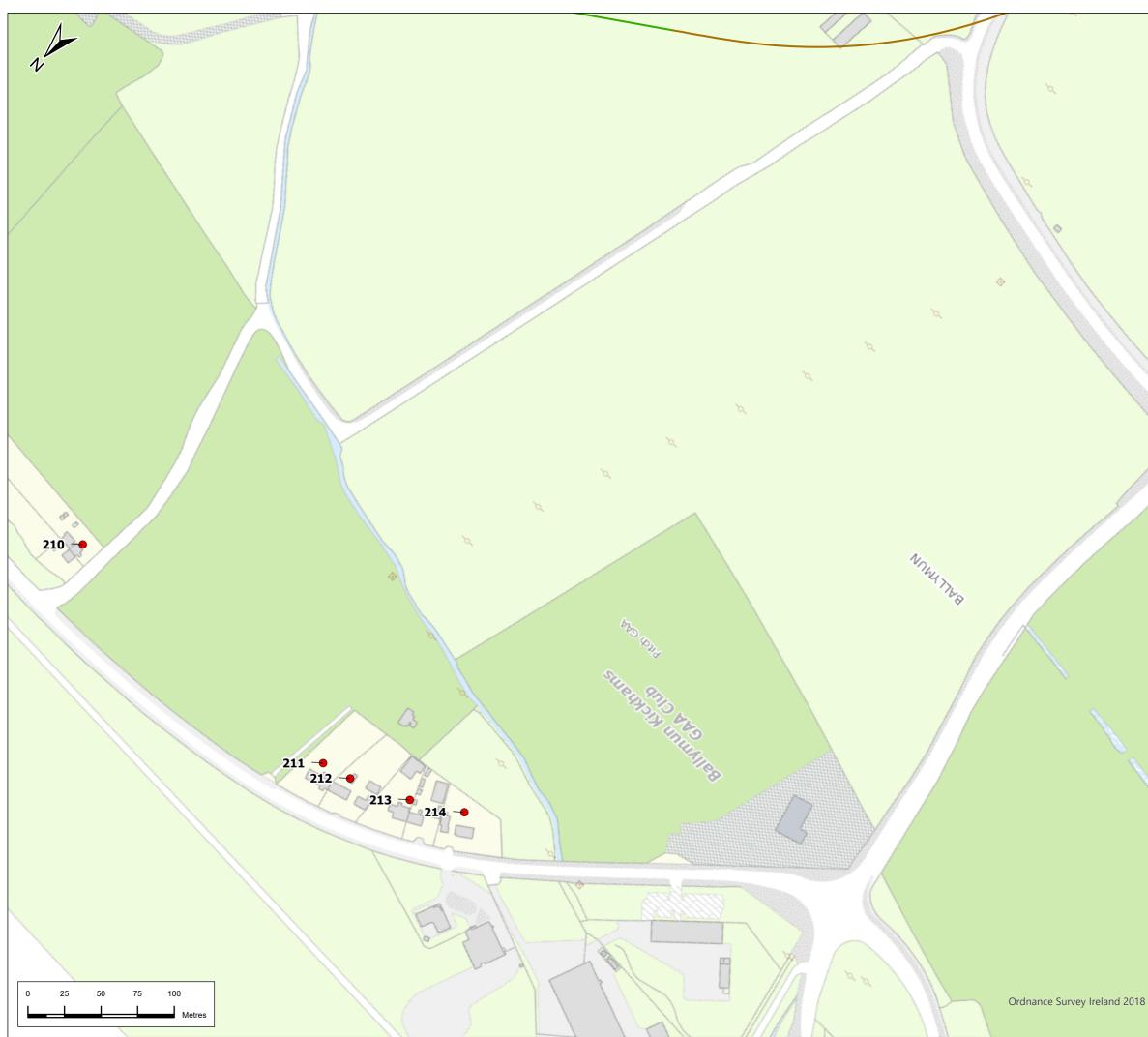
©Ordnance Survey Ireland 2022/OSi\_NMA\_273. All elevations are in metres and relate to OSi Geoid Model (OSGM02) Malin Head as defined by existing Project Contro All Co-ordinates are in Irish Transverse Mercator Grid (ITM) as defined by OSi active GPS station Tallaght College (TLLG).





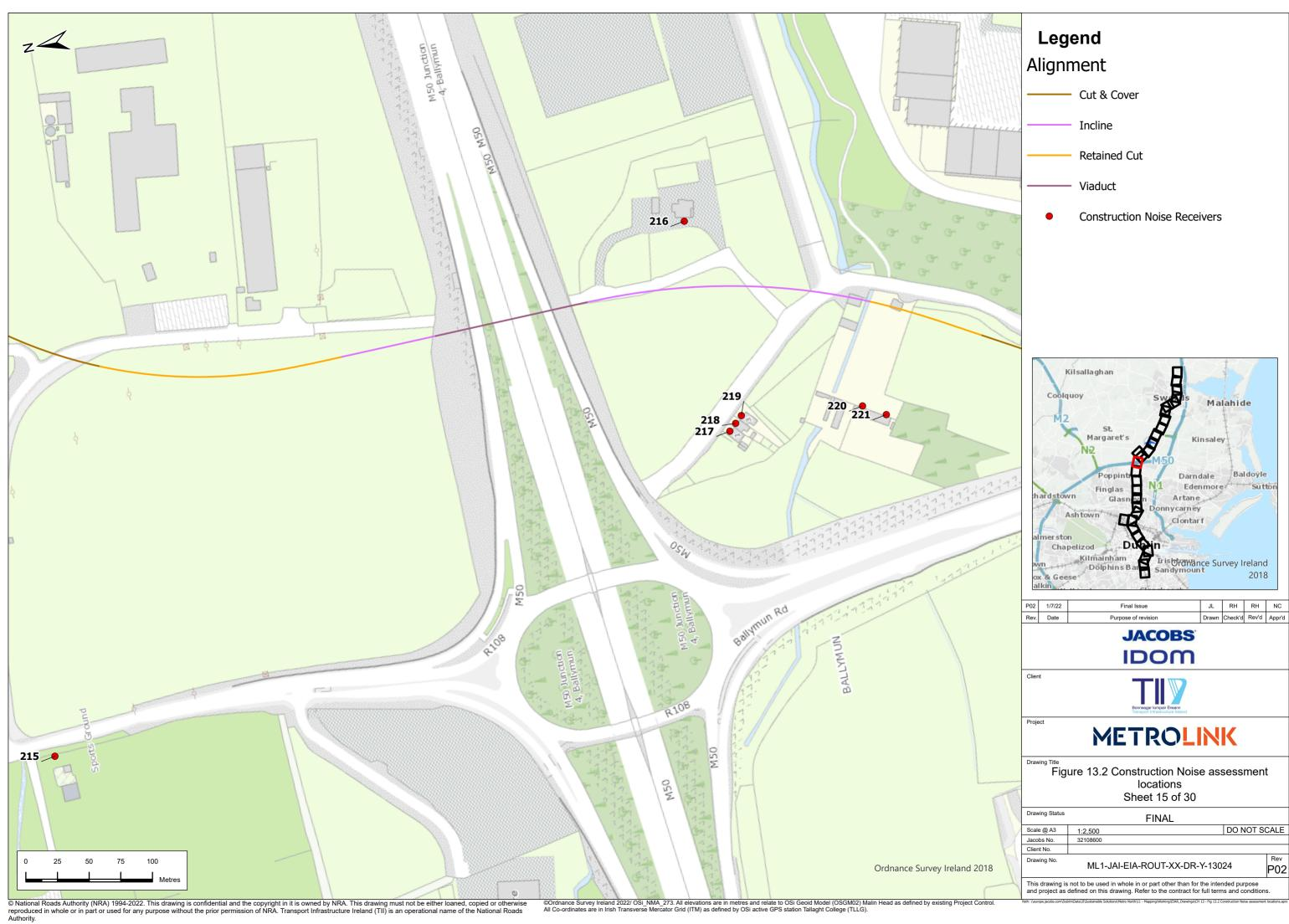
©Ordnance Survey Ireland 2022/OSi\_NMA\_273. All elevations are in metres and relate to OSi Geoid Model (OSGM02) Malin Head as defined by existing Project Contro All Co-ordinates are in Irish Transverse Mercator Grid (ITM) as defined by OSi active GPS station Tallaght College (TLLG).

rol.

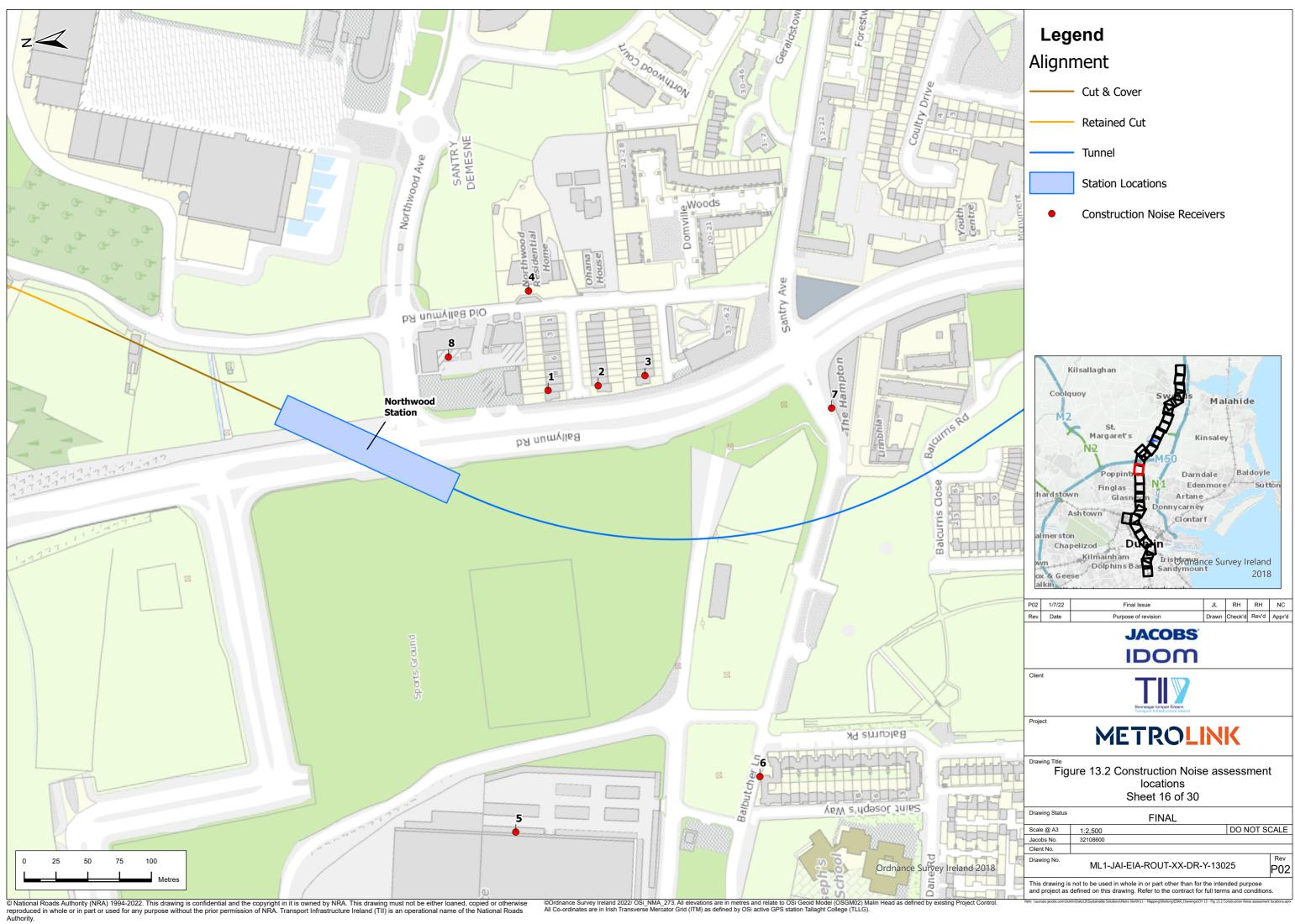


©Ordnance Survey Ireland 2022/OSi\_NMA\_273. All elevations are in metres and relate to OSi Geoid Model (OSGM02) Malin Head as defined by existing Project Control All Co-ordinates are in Irish Transverse Mercator Grid (ITM) as defined by OSi active GPS station Tallaght College (TLLG).

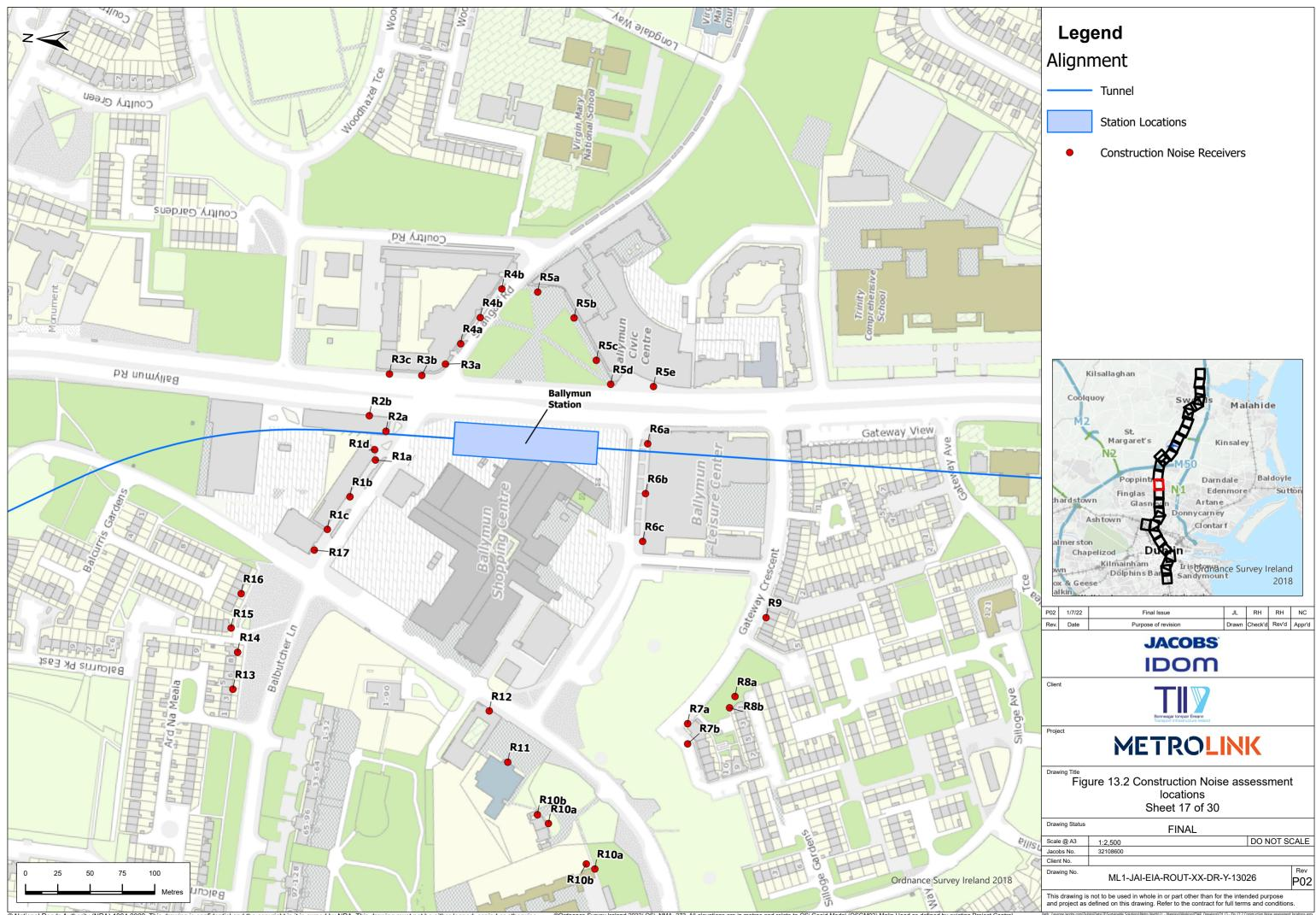




©Ordnance Survey Ireland 2022/OSI\_NMA\_273. All elevations are in metres and relate to OSI Geoid Model (OSGM02) Malin Head as defined by existing Project Contro All Co-ordinates are in Irish Transverse Mercator Grid (ITM) as defined by OSI active GPS station Tallaght College (TLLG).

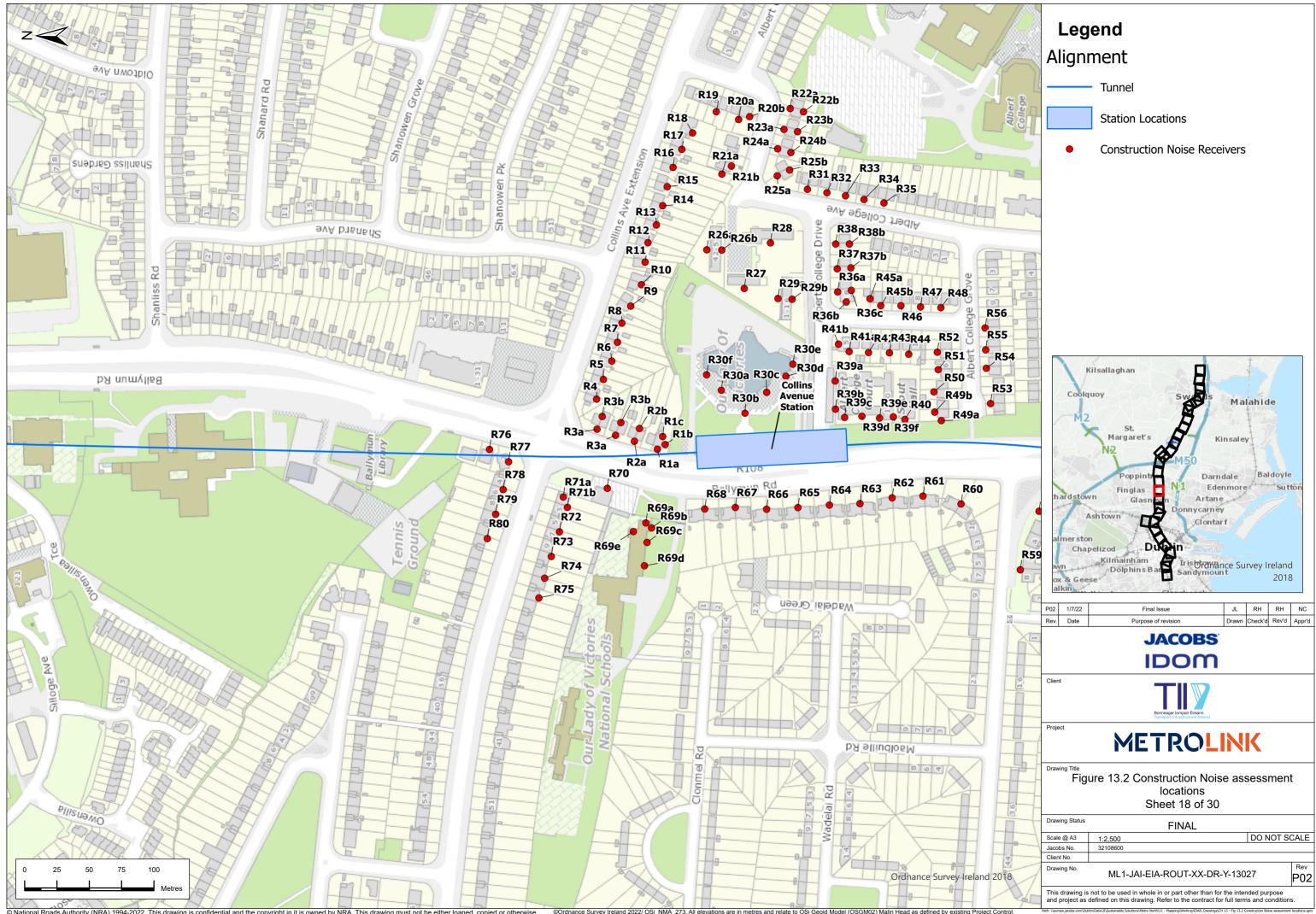


©Ordnance Survey Ireland 2022/OSI\_NMA\_273. All elevations are in metres and relate to OSI Geoid Model (OSGM02) Malin Head as de All Co-ordinates are in Irish Transverse Mercator Grid (ITM) as defined by OSI active GPS station Tallaght College (TLLG).

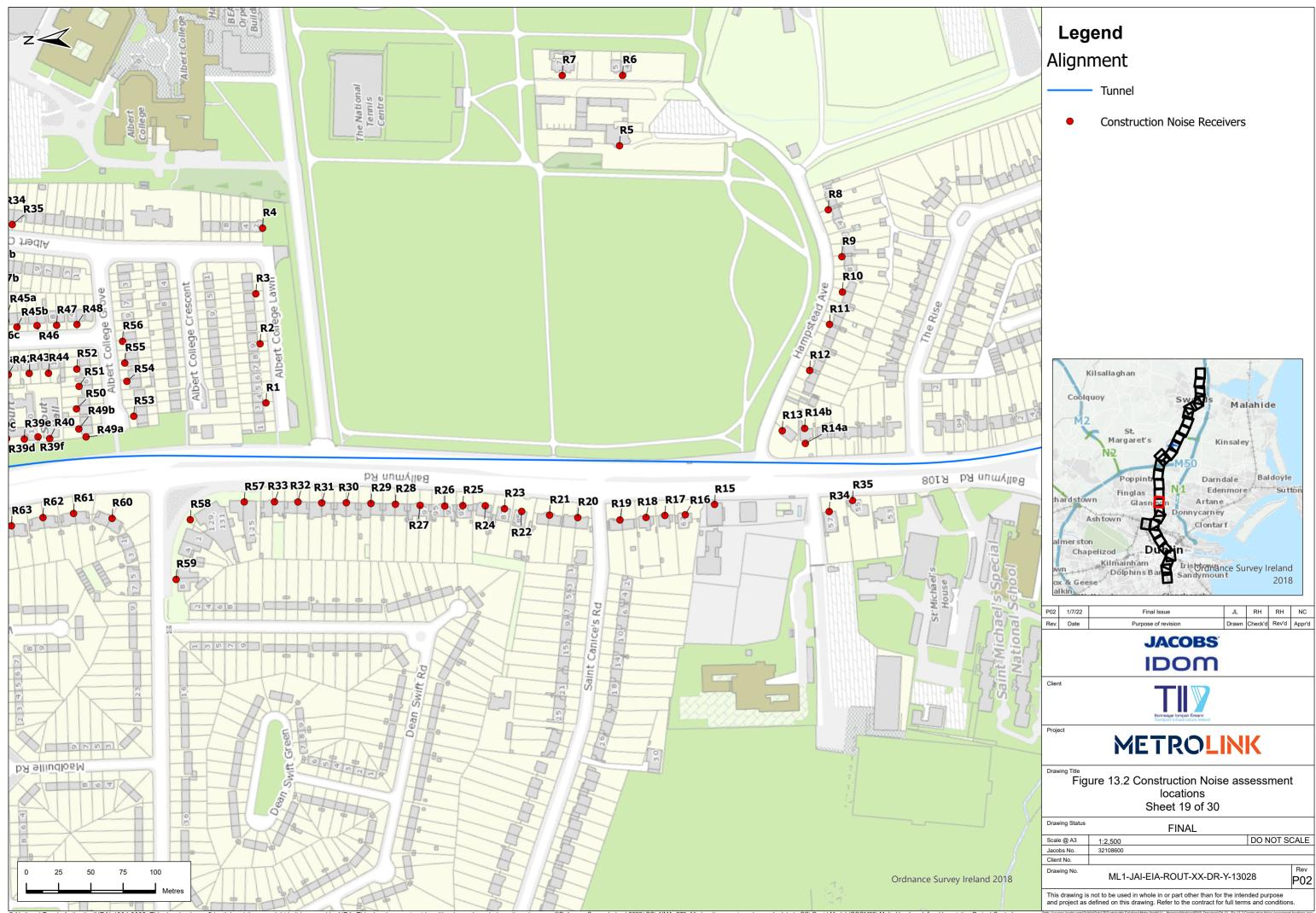


©Ordnance Survey Ireland 2022/OSi\_NMA\_273. All elevations are in metres and relate to OSi Geoid Model (OSGM02) Malin Head as defined by existing All Co-ordinates are in Irish Transverse Mercator Grid (ITM) as defined by OSi active GPS station Tallaght College (TLLG). trol.

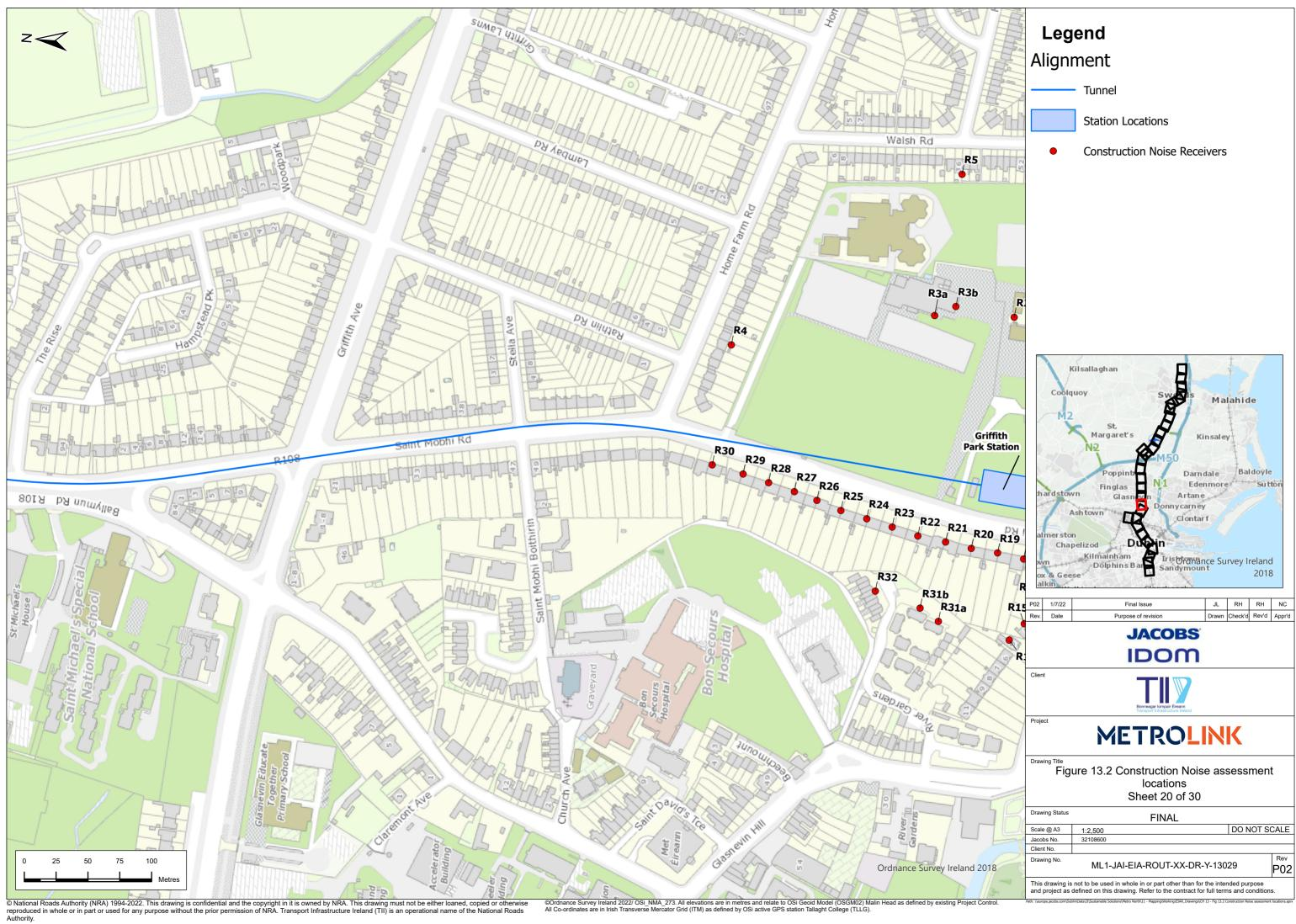
stanable Solutions\Metro North\11 - Mapping\Working\EIAR\_Drawings\CH 13 - Fig 13.2 Const

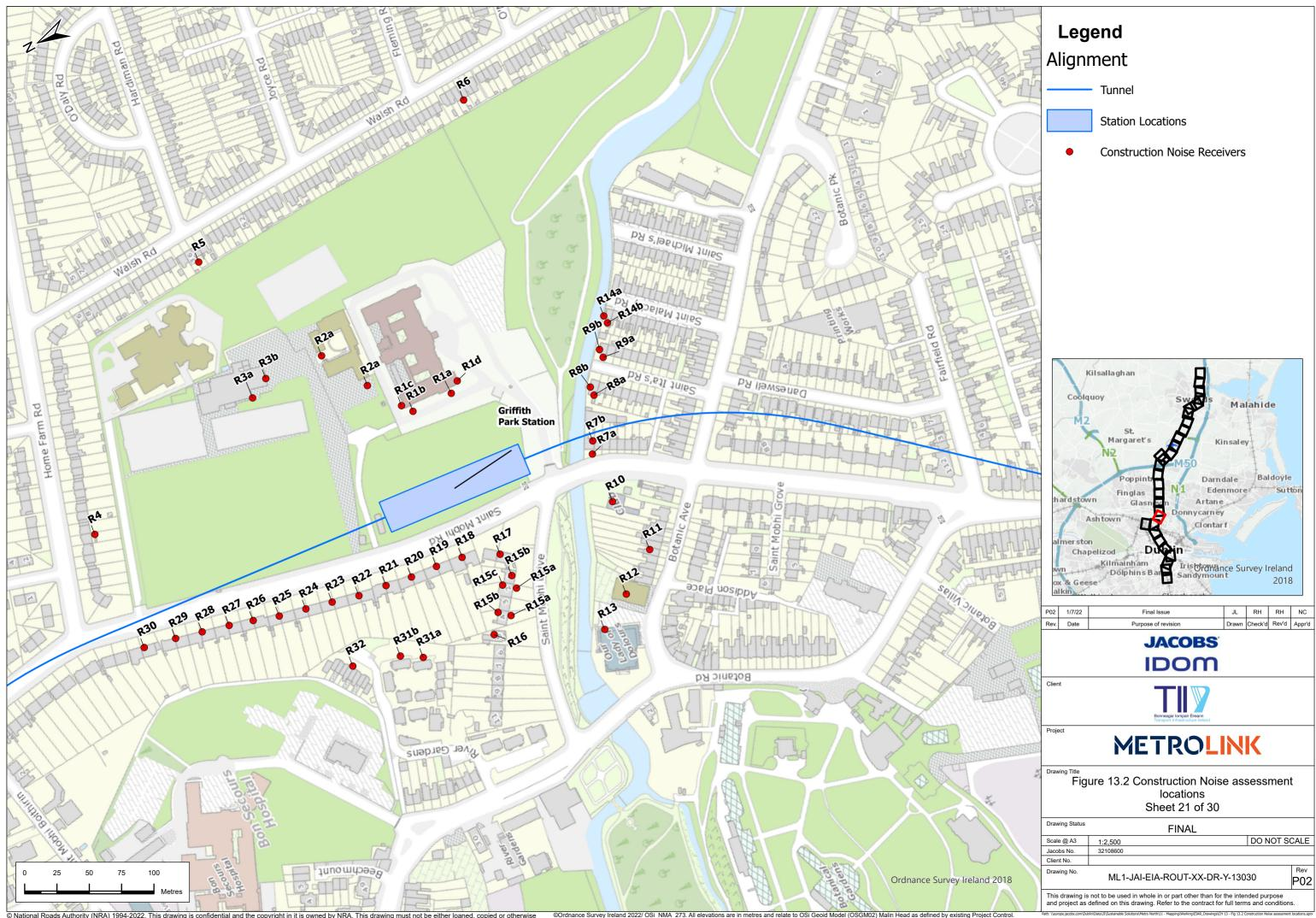


©Ordnance Survey Ireland 2022/ OSi\_NMA\_273. All elevations are in metres and relate to OSi Geoid Model (OSGM02) M All Co-ordinates are in Irish Transverse Mercator Grid (ITM) as defined by OSi active GPS station Tallaght College (TLLG).

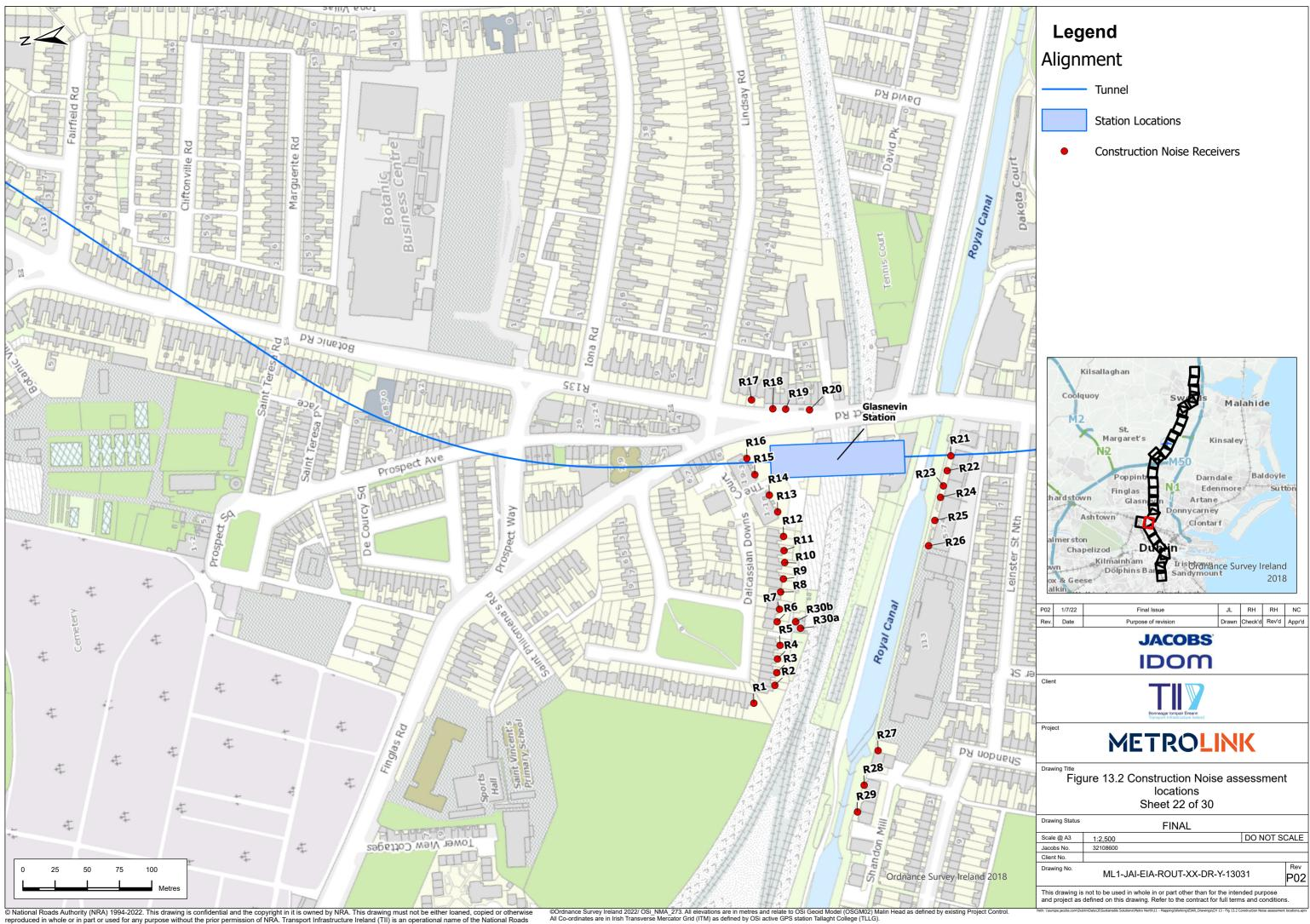


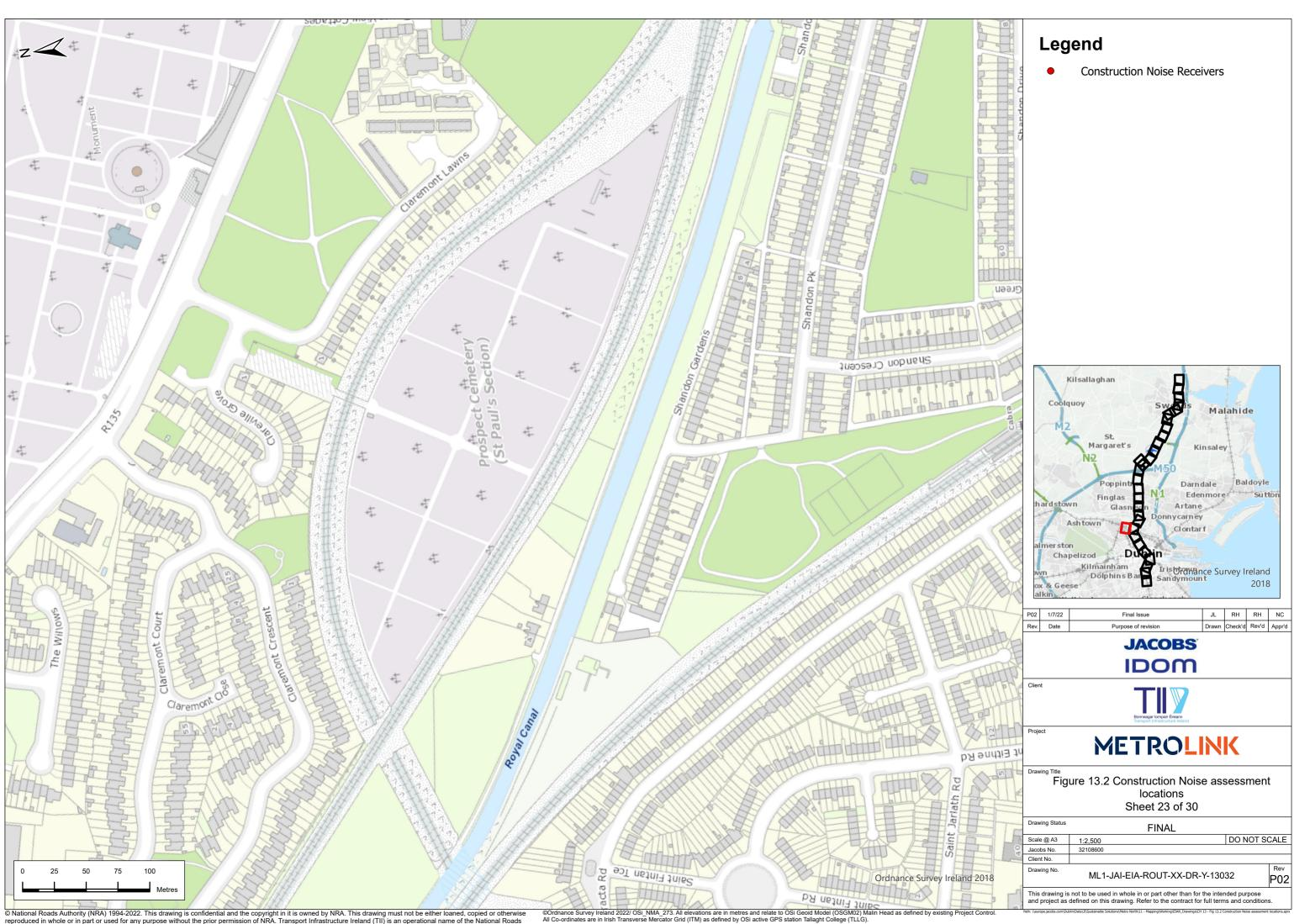
Cordnance Survey Ireland 2022/OSI\_NMA\_273. All elevations are in metres and relate to OSI Geoid Model (OSGM02) Malin Head as defined by existing Project Contro All Co-ordinates are in Irish Transverse Mercator Grid (ITM) as defined by OSI active GPS station Tallaght College (TLLG).

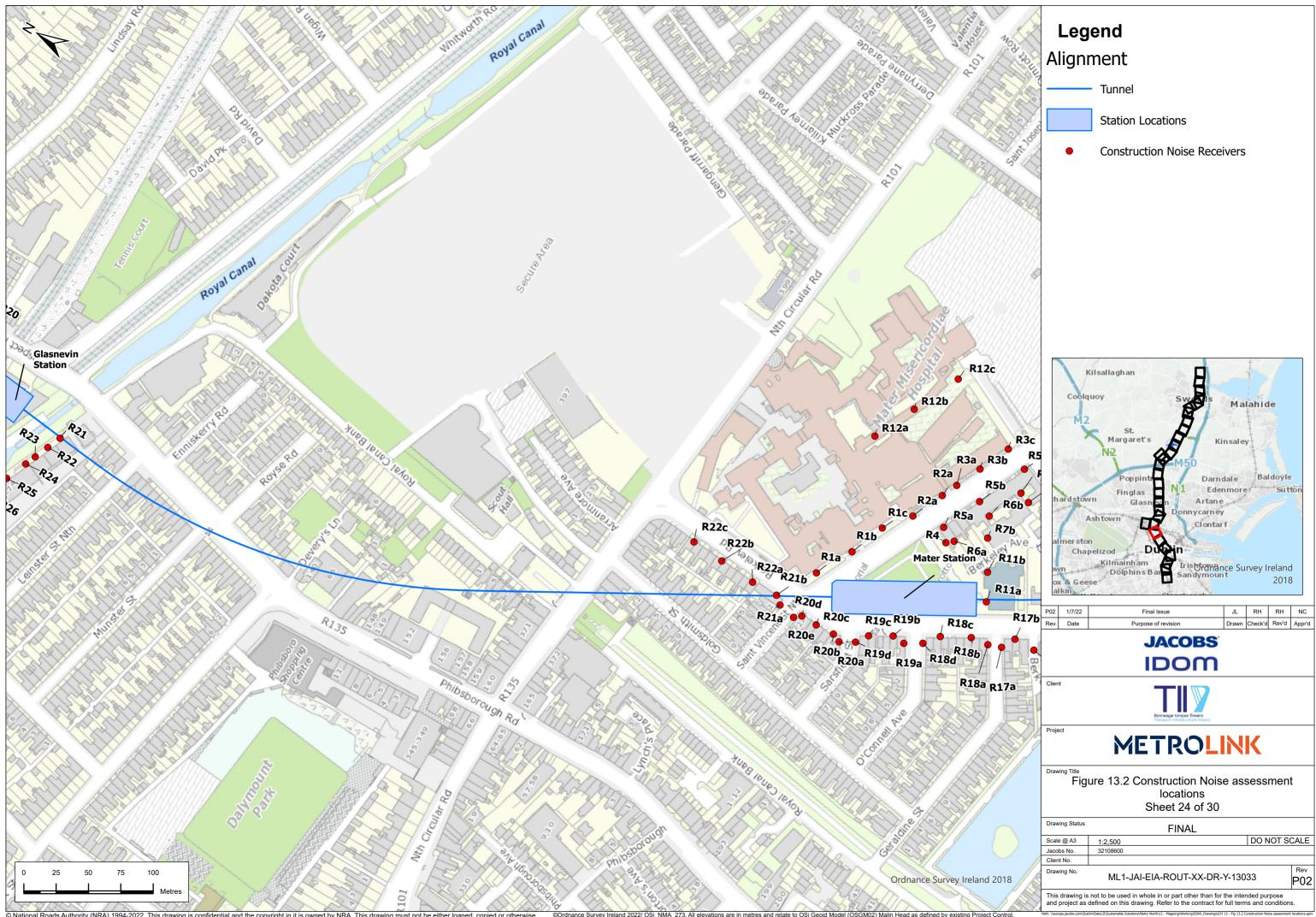




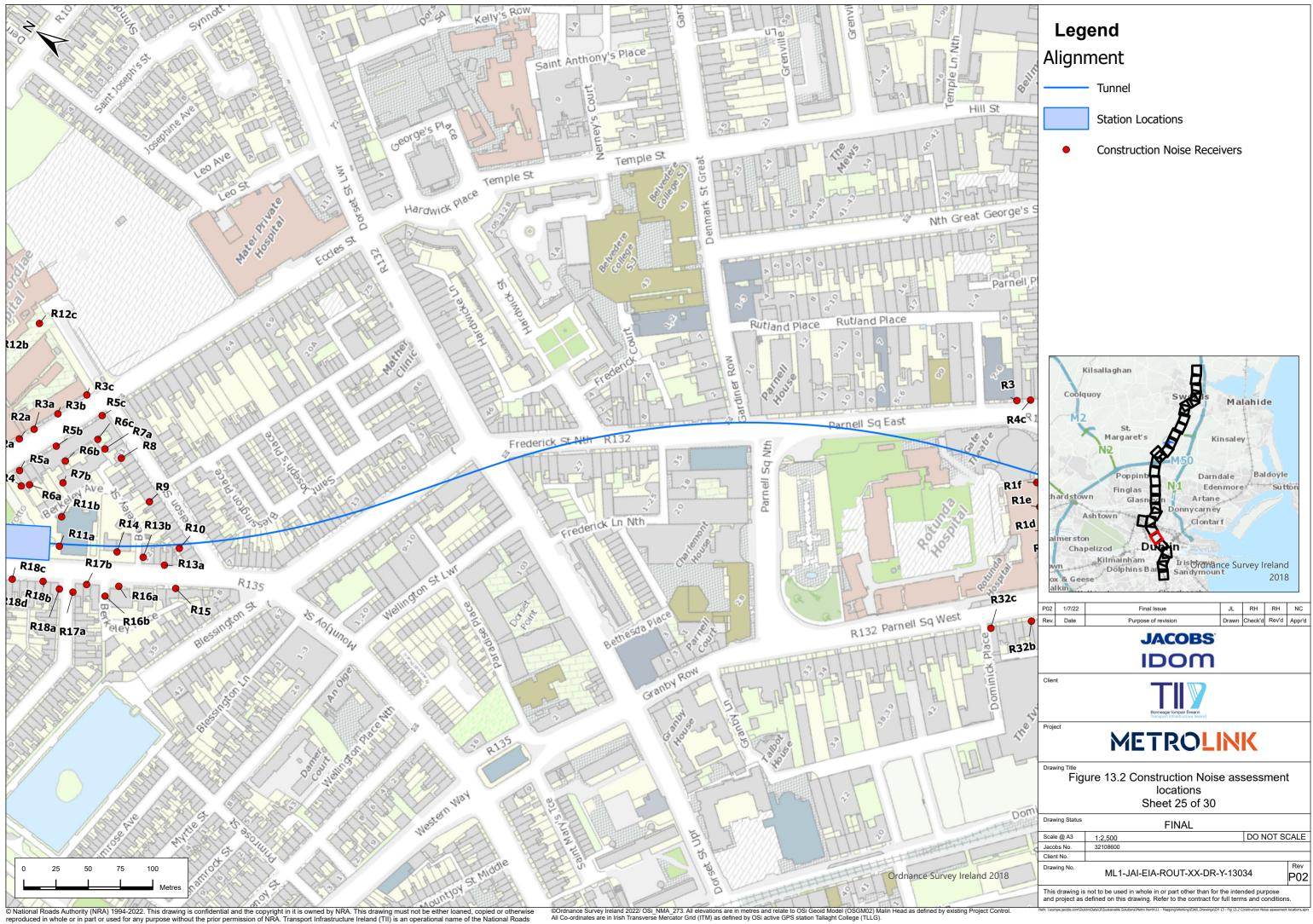
©Ordnance Survey Ireland 2022/OSI\_NMA\_273. All elevations are in metres and relate to OSI Geoid Model (OSGM02) Ma All Co-ordinates are in Irish Transverse Mercator Grid (ITM) as defined by OSI active GPS station Tallaght College (TLLG).

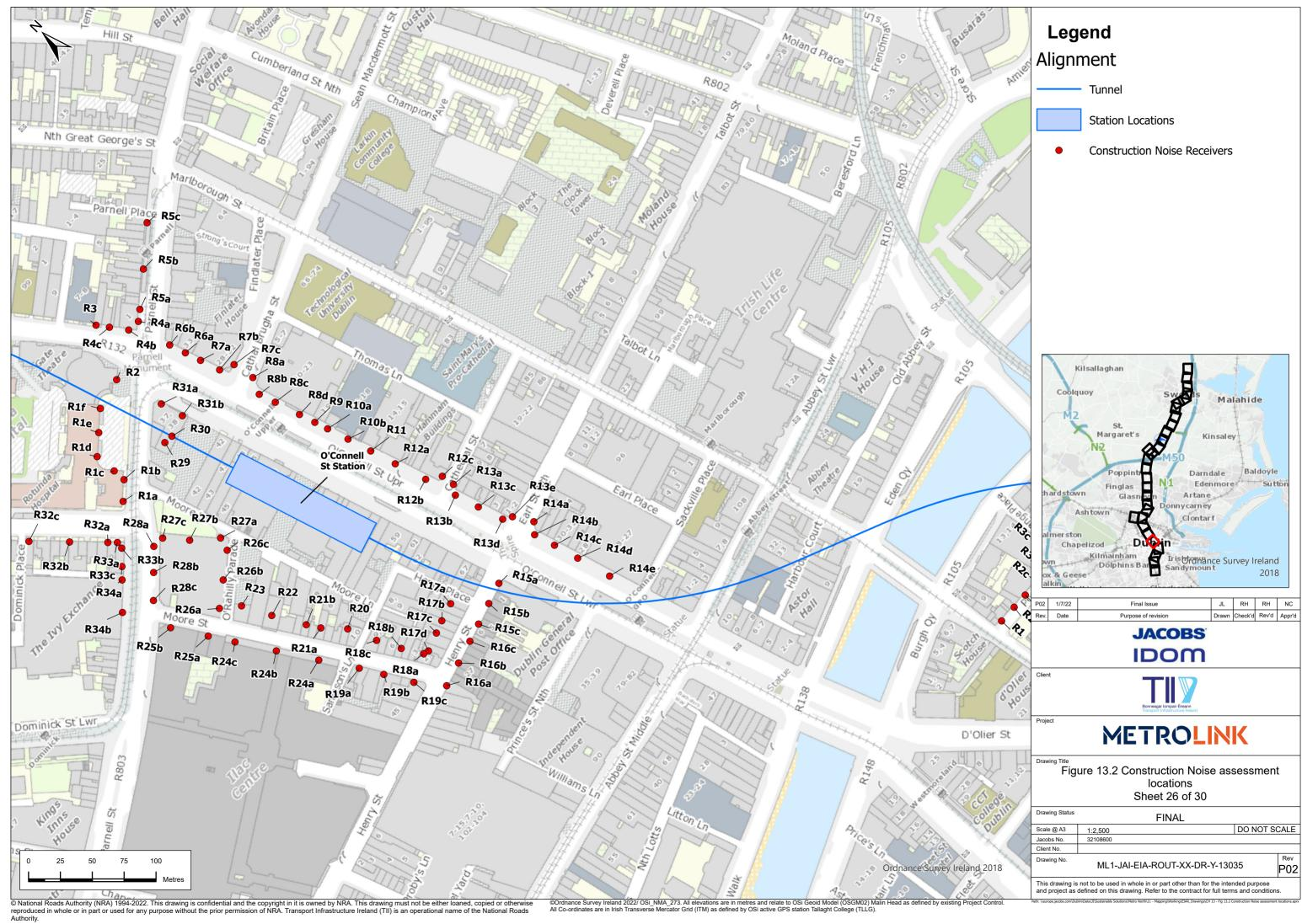




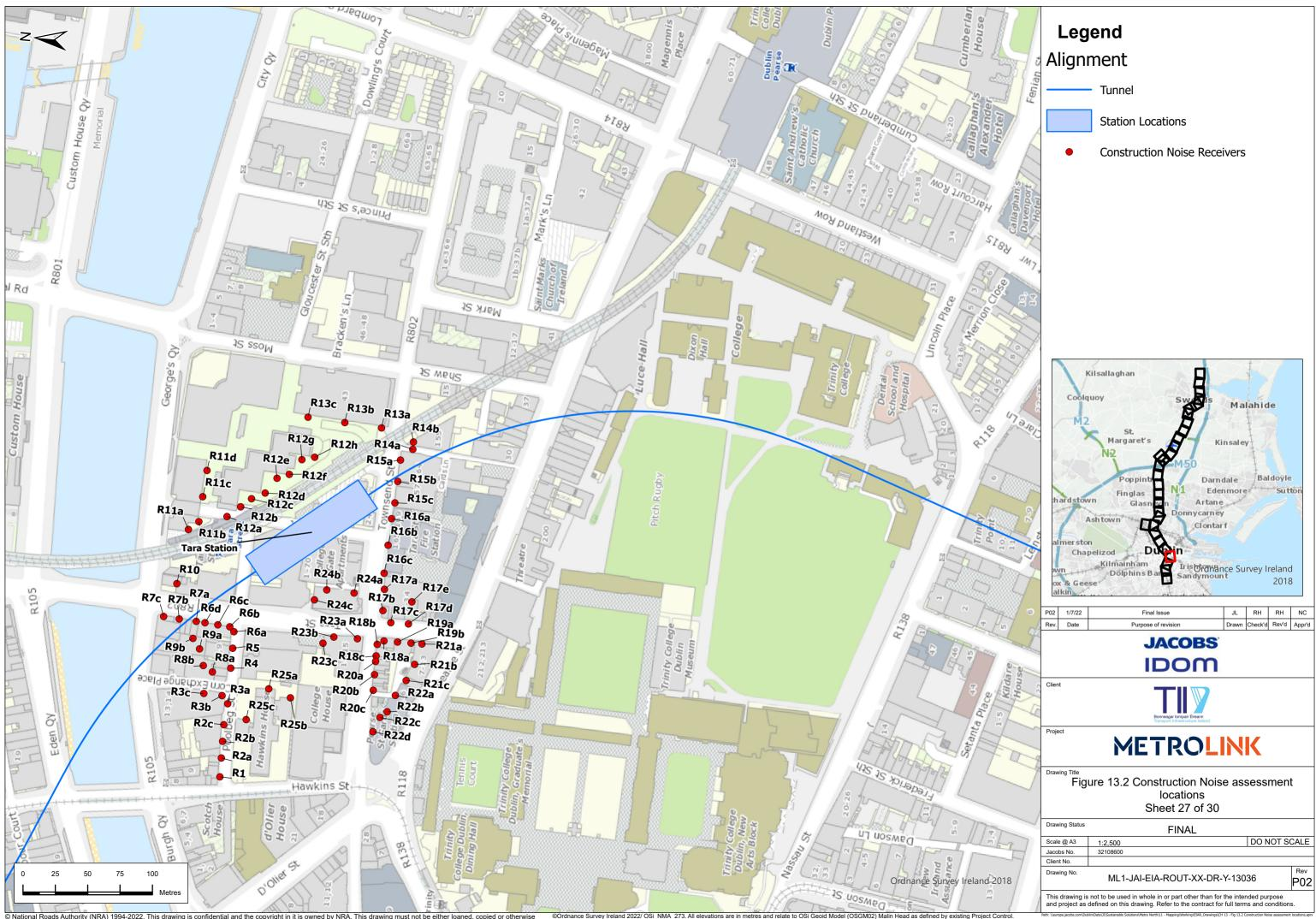


©Ordnance Survey Ireland 2022/ OSi\_NMA\_273. All elevations are in metres and relate to OSi Geoid Model (OSGM02) Ma All Co-ordinates are in Irish Transverse Mercator Grid (ITM) as defined by OSi active GPS station Tallaght College (TLLG).

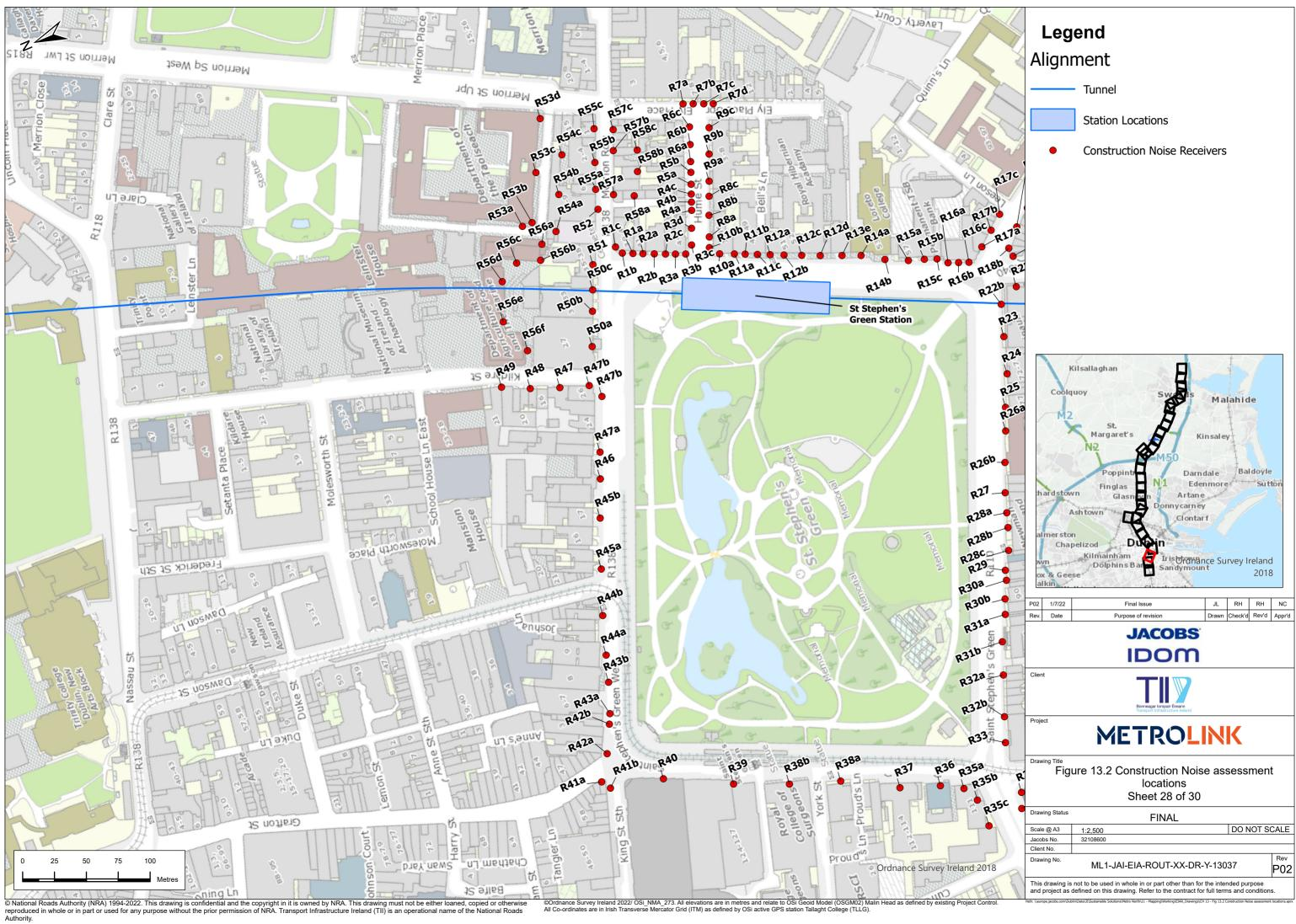




©Ordnance Survey Ireland 2022/OSI\_NMA\_273. All elevations are in metres and relate to OSi Geoid Model (OSGM02) Ma All Co-ordinates are in Irish Transverse Mercator Grid (ITM) as defined by OSi active GPS station Tallaght College (TLLG).



©Ordnance Survey Ireland 2022/ OSi\_NMA\_273. All elevations are in metres and relate to OSi Geoid Model (OSGM02) M All Co-ordinates are in Irish Transverse Mercator Grid (ITM) as defined by OSi active GPS station Tallaght College (TLLG).



©Ordnance Survey Ireland 2022/ OSi\_NMA\_273. All elevations are in metres and relate to OSi Geoid Model (OSGM02) Ma All Co-ordinates are in Irish Transverse Mercator Grid (ITM) as defined by OSi active GPS station Tallaght College (TLLG).

